EASTERVILLE

Easterville is a Northern Community located beside the Chemawawin Cree Nation, on Highway 327. The community was formed in the early 1960's on the shores of Cedar Lake due to Hydro developments in the area. Commercial fishing is important to the region.

POPULATION BY AGE 2016 total population

22%

20-39

MEDIAN AGE 11

11%

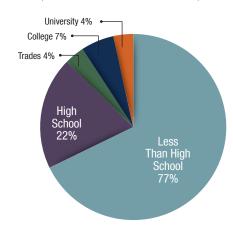
40-64

0%

65 +

EDUCATIONAL ATTAINMENT

2016 total population 15 year and over - 765 (INCLUDES EASTERVILLE AND CHEMAWAWIN FIRST NATIONS)



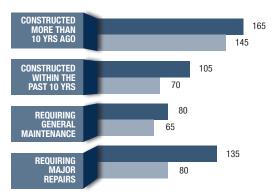
MEDIAN HOUSEHOLD INCOME



PRIVATE DWELLING CHARACTERISTICS

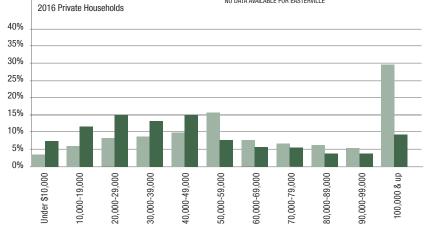
2016 2006

LOOK NORTH



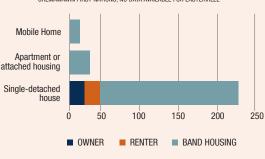
MEDIAN MONTHLY SHELTER COSTS 2016 - OWNED DWELLING \$417* MEDIAN MONTHLY SHELTER COSTS 2016 - RENTED DWELLING \$375* MEDIAN VALUE OF DWELLINGS IN 2016 \$200, 162*

- HOUSEHOLD INCOME
- CHAMAWAWIN FIRST NATIONS
 MANITOBA
 NO DATA AVAILABLE FOR EASTERVILLE



HOUSING TYPE IN 2016 CHEMAWAWIN FIRST NATIONS, NO DATA AVAILABLE FOR EASTERVILLE

0-19



INDUSTRY HIGHLIGHTS

FOR CHEMAWAWIN FIRST NATIONS, NO DATA AVAILABLE FOR EASTERVILLE

TOP 5 LARGEST INDUSTRIES

Education	
Public Administration	
Healthcare	
Forestry, fishing and hunting	
Construction	

GROWING INDUSTRIES

(GROWTH OF OVER 10 JOBS FROM 2006-2016)

Education

Manufacturing



LABOUR FORCE BY OCCUPATION

Percentage of labour force - 2016

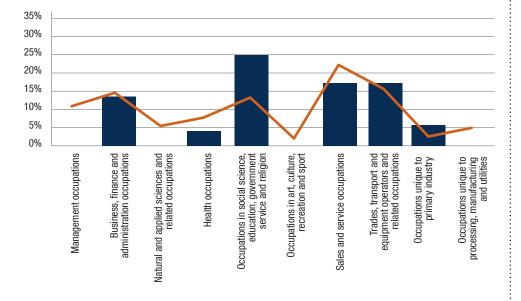
260 People in the Labour Force in 2016 population 15 years and older DATA AVAILABLE FOR CHEMAWIN FIRST NATIONS ONLY

EMPLOYMENT



CHEMAWAVIN FIRST NATIONS NO DATA AVAILABLE FOR EASTERVILLE

MANITOBA



FOOTNOTES:

1. DATA SOURCE (UNLESS NOTED OTHERWISE) STATISTICS CANADA, CENSUS OF POPULATION, 2016 CATALOGUE NO. 98-316-X2016001

2. DATA SOURCE FOR POPULATION AND INCOME: STATISTICS CANADA, CENSUS OF POPULATION, 2016 CATALOGUE NO. 98-316-X2016001; 2011 NHD, CATALOGUE NO.

.....

- 99-004-XWE; 2006 COMMUNITY PROFILES; 2001 COMMUNITY PROFILES AND 1996 PROFILE OF CENSUS DIVISIONS AND SUBDIVISIONS. 3. DATA SOURCE FOR LABOUR: STATISTICS CANADA, CENSUS OF POPULATION, 2016 CATALOGUE NO. 98-316-X2016001; 2006 COMMUNITY PROFILES.
- 4. DATA ROUNDING WILL IMPACT TOTALS AND PERCENTAGES, MOST NOTABLY IN SMALLER COMMUNITIES.

COMMUTING FLOW

# OF WORKERS	RESIDENCE	PLACE OF WORK
75	Chemawawin	Chemawawin
75	Chemawawin	Unorganized*
*DIVISION NO. 21, UNORG	ANIZED	

LABOUR FORCE BY INDUSTRY CHEMAWAWIN FIRST NATIONS

INDUSTRY	PERSONS In Labour Force in 2016	CHANGE IN LABOUR FORCE 2006-2016
Educational services	60	15
Public administration	45	-35
Healthcare and social assistance	35	5
Agriculture, forestry, fishing and hunting	15	5
Construction	15	-15
Administrative and support, waste management	15	-5
Utilities	10	0
Manufacturing	10	10
Retail trade	10	-10
Transportation and warehousing	10	0
Mining and oil and gas extraction	0	0
Wholesale trade	0	0
Information and cultural industries	0	0
Finance and insurance	0	0
Real estate and rental and leasing	0	0
Professional, scientific and technical	0	0
Management of companies	0	0
Arts, entertainment and recreation	0	0
Accommodation and food services	0	-10
Other services (except public administration)	0	0

LOOK ÑORTH

BUSINESS HIGHLIGHTS (Division No. 21)

BUSINESS TYPE	NUMBER OF BUSINESSES	NUMBER OF JOBS
Educational services	15	950+
Copper-zinc ore mining	3	600+
Social assistance services (including Day Care)	31	550+
Non-ferrous metal foundries	1	500+
General hospitals	3	450+
Restaurants and drinking places	40	400+
Nursing and residential care facilities	10	400+
Building construction	36	350+
Aboriginal public administration	6	300+
Traveller accommodations	48	300+
Grocery and beverage stores	16	300+
Local, municipal and regional public administration	7	300+
Ambulatory health care services	41	250+
Seafood, food and beverage product wholesalers	7	250+
Paper mills	1	200+
Motor vehicle and parts dealers	17	200+
Real estate	155	200+
Truck transportation	28	200+
Rail transportation	3	150+
Support activities for mining	12	150+
Air transportation	10	150+
Fishing, hunting and trapping	39	100+

TOTAL NUMBER OF JOBS (Division No. 21) Over 9,000

TOTAL NUMBER OF BUSINESSES (Division No. 21) 1182



BUSINESS OPPORTUNITIES

Easterville Community Council

Contact: Darlene Thomas

Phone: (204) 329-2080

Footnote:

1. This list of businesses are located in Division No. 21 and have a corporate income tax account, payroll deduction account, GST account, report business income on personal income tax, or are a charity.

2. Data source: December 2019 Business Location Counts by CSD (Manitoba)

INFRASTRUCTURE / UTILITIES

TELECOMMUNICATIONS

Telephone (Landline and cell service) Satellite internet Carriers: Bell MTS, Xplornet Comstream



ELECTRICITY

Manitoba Hydro



HIGHWAYS #327-gravel 21 km to #60 (RTAC)



AIRPORTS

FREIGHT CARRIERS

Unattended emergency gravel airstrip is located on the edge of the community.

Gardewine North - http://www.gardewine.com/

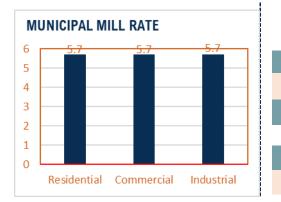


WATER/WASTEWATER Source: Well water is cholrinated and pumped to two pumphouses and a standpipe.



LOOK ÑORTH

TAXES



PROVINCIAL INCOME TAX				
Up to \$33,389 = 10.80%				
Up to \$72,164 = 12.75%				
Over \$72,164 = 17.40%				
PROVINCIAL SALES TAX				
Federal GST = 5%				
Provincial PST—7%				

TAXABLE ASSESSMENT (2016) (Building, Property and Grants) \$852,6120

Business Tax - 3.75%

ADDITIONAL COMMUNITY CONTACTS

LOCAL ATTRACTIONS AND EVENTS

Winter Days Community Hall	Travel Manitoba - Manitoba North	www.travelmanitoba.com/Manitoba-north	
Skating Rink Baseball Diamonds	Nearest Accommodation	Grand Rapids	
Playgrounds		(204) 329-2420	
Basketball Court	University College of the North		
School Gym			

ŝ

COMMUNITY CONTACT

Easterville Community Council **Darlene Thomas** Box 116 Easterville, MB ROC 0V0 Phone: 204-329-2080 Email: eastervillecc@xplornet.com



LOOK NORTH CONTACT

Contact your local Look North office for more detailed information about statistics or business data for your community. Your local contact is:

Ken Slobodian Look North 15 Moak Crescent Thompson, MB R8N 2B8 Phone: (204) 778-4138 ext. 253 Email: kslobodian@cedf.mb.ca

